

Cyclogenesis in the lee of the Atlas Mountains: a factor separation numerical study

K. Horvath¹, L. Fita², R. Romero², B. Ivancan-Picek¹, and I. Stiperski¹

¹Meteorological and Hydrological Service of Croatia, Gric 3, 10000 Zagreb, Croatia ²University of the Balearic Islands, Ctra. de Valldemossa, 07122 Palma de Mallorca, Spain

Received: 23 October 2005 - Revised: 13 December 2005 - Accepted: 20 December 2005 - Published: 9 May 2006

Abstract. The initiation of a deep and severe impact Mediterranean cyclone in the lee of Atlas Mountains is investigated by a series of numerical experiments using the MM5 forecast model. Roles of orography, surface sensible heat flux and an upper-level potential vorticity anomaly are identified using factor separation method. Results of model simulations show that orography blocking is responsible for generation of the low-level shallow vortex in the first phase of lee development. Upper-level potential vorticity is a principal ingredient of this event, responsible for a dominant deepening effect in the later stage of lee formation. Analysis of cyclone paths shows that orography tends to keep the cyclone stationary, while upper-level dynamical factors are crucial for advection of the system to the Mediterranean Sea. The most noteworthy influence of surface sensible heat flux is identified as an afternoon destruction of a surface baroclinic zone and associated weaker cyclogenesis.

1 Introduction

The purpose of this paper is to analyse the first phase of a deep Mediterranean cyclone that originated in the lee of the Atlas Mountains and caused a range of severe weather events throughout its movement over the Mediterranean Sea in November 2004. In this study, the Factor Separation method will be applied to investigate the influences of orography, sensible heat flux and an upper-level potential vorticity anomaly as well as their mutual interactions during the lee stage of cyclone development. The paper is organised as follows: Sect. 2 gives an observational evidence of the analysed case while Sect. 3 presents the model description and control run simulation. Section 4 analyses the Factor Separation method results and provides a related discussion. Finally, concluding remarks are summarised in Sect. 5.

2 Observational data

Observational data in Sahara region is rather sparse, so usually reliance is made on the ability of the model to forecast regional weather events (Fig. 1). However, for the purpose of analysis and a rough model verification, we will inspect EUMETSAT water-vapor (Fig. 2) Meteosat MSG imagery. A strong upper-level trough extended over the wide Mediterranean and Western European region. A notable dark stripe on the figure indicates the subsidence area on the cyclonic part of the jet stream, identifying the area of very low water vapor content and the highest upper-level PV values. Near the southern end of the dark stripe, above the lee of the High Atlas, evidences of the early stage of cyclogenesis can be identified. On 14 November, in a maturing stage of the cyclone development, a strong frontal activity can be identified over the southern Italy on the high-resolution visible spectra satellite image (not shown), indicating the existence of heavy flood-raising precipitation that reached 200 mm/24 h. At about the same time, strong pressure gradients got built up over the region of Dinaric Alps, giving rise to severe mesoscale Bora phenomenon along the Eastern Adriatic coast. Measurements showed the existence of sustained winds of 35 ms^{-1} over the 24 h interval over a wide area of Eastern Adriatic coast and gusts occasionally reaching $60 \,\mathrm{ms}^{-1}$, that were one of the highest Bora gust values ever recorded.

3 Model description and the control run

The simulations were performed with the non-hydrostatic version of the fifth generation Pennsylvania State University – National Center for Atmospheric Research mesoscale model MM5 (Dudhia, 1993; Grell et al., 1994). Initial and boundary conditions were provided from the global NCEP/NCAR (National Centers for Environmental Prediction/National Center for Atmospheric Research) Final Analysis (FNL).

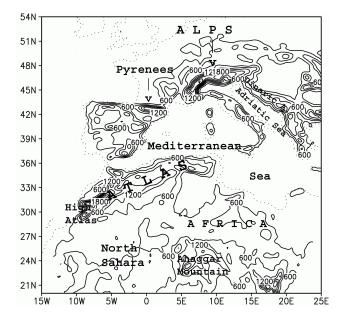


Fig. 1. The Western Mediterranean and North-West Africa region with sites mentioned in the text. The area corresponds to a 24-km resolution model orography in the domain, with contours every 300 m, starting from 300 m.

MET8 12 NOV 2004 1200 WV-062-2




Fig. 2. Water-vapour 6.2 level 1.5 Meteosat MSG image for 12 Nov 2004 12:00 UTC showing an upper level trough over Western Europe and North Africa. The arrow (A) denotes the jet stream, the dashed line (B) the associated dark stripe, while the point C denotes the cyclone initiation point.

The synoptic setting, within which the range of severe weather events over the Mediterranean area developed between 13 to 15 November 2004, followed a deep cyclogenesis initiated in the lee of the Atlas Mountains. The synoptic pattern at low levels was dominated by an stationary Azore anticyclone producing a strong northerly winds over eastern Atlantic and Portugal area (Fig. 3a). The initiation of the low-level vortex was rather well simulated, although with a small time delay. The upper-level potential vorticity core at 300 hPa reached 14 PVU at the time it was advected over the Atlas region. This cut-off upper tropospheric low induced a closed upper-air circulation as indicated by the geopotential height distribution (Fig. 3b). On 14 November 00:00 UTC, cyclone left the lee and entered the Mediterranean area reaching 1000 hPa in the centre, characterized with a well-defined frontal structure (Fig. 3c). The simulation reasonably well captured the lee cyclone initiation and the associated atmospheric synoptic conditions.

4 Factor separation on the Atlas lee cyclogenesis

Factor Separation (FS) method allows us to quantify not only the contributions of the sole factors, but also their mutual synergies and is a useful approach if interactions among investigated factors are expected. The method is fully described in Stein and Alpert (1993), and has been used in many studies (e.g. Alpert et al., 1996; Romero et al., 1997). The factors chosen in this study were the Atlas orography, an upper-level PV anomaly and surface sensible heat flux. Whilst the first two factors influenced the cyclone formation and deepening in line with a general theory of lee cyclogenesis, surface sensible heat flux was chosen to shed light on its specific influence in the arid Saharan region of the lee of the Atlas Mountains. The removal of the upper-level potential vorticity anomaly from initial conditions was performed by applying a piecewise PV inversion scheme (Davis and Emanuel, 1991) on the Ertel's potential vorticity fields. However, in the simulations with the total upper-level PV anomaly removed from the initial conditions, the cyclone was excessively changed, both in intensity and in path. Thus, in order to keep the similarity with the real case, a PV perturbation used for our sensitivity study addressed only part of the total PV anomaly (Fig. 4). This resulted in the upper-level PV anomaly that e.g. on 12 November 06:00 UTC reached 8 PVU at 300 hPa level, compared to the almost 14 PVU reached by the upper-level PV anomaly in the control run. This should be kept in mind when considering the quantitative contributions of the upper-level potential vorticity and its interactions. Figure 5 presents the time evolution of the factor contributions to the mean sea level pressure value illustrating the dominance of different processes at different stages of cyclone development. The analysis focused on the period starting at 12 November 00:00 UTC (24 h after the simulation started) what is the approximate time of cyclogenesis commencement in the simulation.

The first pronounced cyclogenetic influence was an orographic one, starting around 12 November 00:00 UTC, cumulatively exerting a 5 hPa deepening on the cyclone. This influence was associated with a frontal retardation and creation of a thermal and a low-level PV anomalies in the lee of the High Atlas that were not present in the simulations

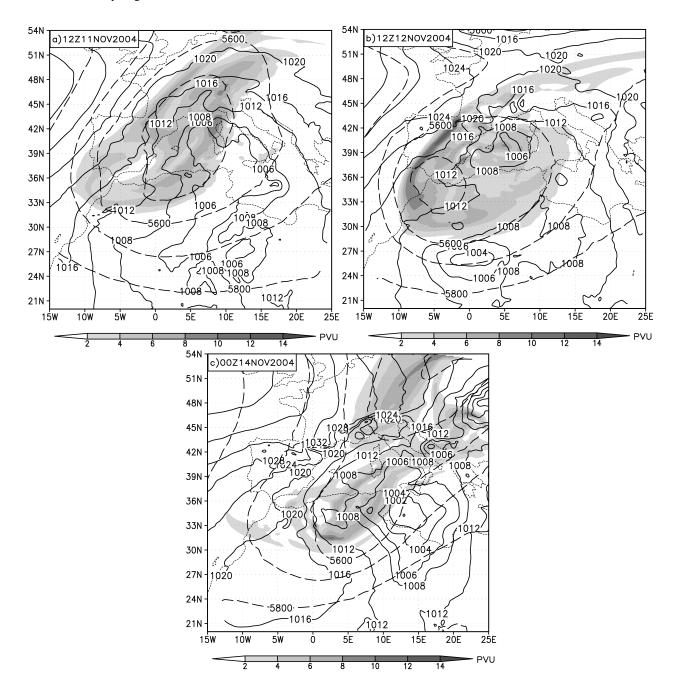


Fig. 3. Model forecast of synoptic scale evolution at 11 Nov 12:00 UTC (**a**), 12 Nov 12:00 UTC (**b**) and 14 Nov 00:00 UTC (**c**). Mean seal-level pressure contours are plotted in continuous line with 4 hPa above 1008 hPa and 2 hPa below 1008 hPa values. Upper-level potential vorticity values at 300 hPa are shaded (white under 2 PVU black over 14 PVU), while geopotential at 500 hPa is plotted in dashed line (every 100 gpm).

without orography. At 13 November 06:00 UTC, the orographic influence first diminished, and then became strongly cyclolytic (a destruction of cyclone). This type of duality of the orographic influence was already noticed in a study of the Alpine cyclogenesis by Alpert et al. (1996) and was probably due to the cyclone movement out the favourable lee area. The upper-level potential vorticity started to contribute to the cyclogenesis at the time its strongest core got advected over the Atlas lee on 12 November 18:00 UTC. Its influence in the subsequent period was associated with a reduced stability of the troposphere and creation of a slightly stronger thermal anomaly at the surface (the inclusion of upper-level PV cooled the air impinging on the Atlas). Furthermore, a stronger positive vorticity advection at upper levels induced greater low-level vertical velocities (e.g. in accordance with the quasi-geostrophic omega equation) and a stronger low-

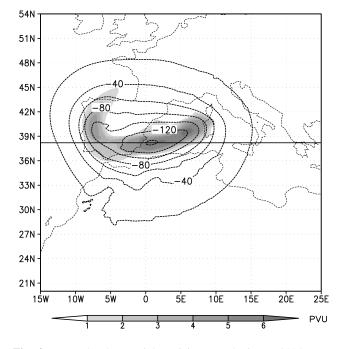


Fig. 4. Upper-level potential vorticity perturbation at 300 hPa removed from the initial conditions at 11 Nov 00:00 UTC, the model simulations starting time. The associated geopotential perturbations at the 300 hPa level are superimposed in dashed line.

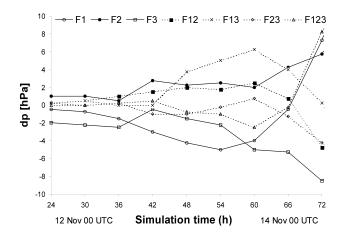


Fig. 5. The 48-hour time evolution for 7 local contributions to the cyclone deepening (hPa), after 24 h of simulation. F1, F2 and F3 are influences of orography, surface sensible heat flux and upperlevel PV perturbation, respectively and are plotted in continuous line. Contributions of synergies are plotted in dashed line (e.g. F13 denotes the contribution of a synergy between orography and upperlevel potential vorticity perturbation).

level convergence, resulting in a more intense low-level vortex development.

The most pronounced contribution of surface sensible heat flux seems to be the afternoon cyclolysis. In simulations without surface sensible heat flux, the absorbed energy during the daytime (when SSHF is directed upwards) caused higher ground temperatures, but lower surface air tempera-

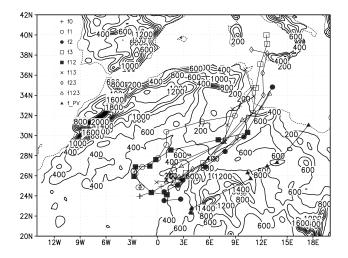


Fig. 6. Time evolution of the cyclone centres in 9 simulations. f0 is the simulation with all three investigated factors withheld, f123 is the control run, while f_PV is the simulation with a totally removed upper-level potential vorticity anomaly from the initial conditions.

tures near the ground and a less intensive atmospheric boundary layer (ABL). In this environment, a weaker ABL and less vertical mixing contributed to a stronger baroclinic zone and a more intensive cyclone deepening. Similar cyclolytic influence in the early stage of a cyclone development has been noticed in work done by Kuo et al. (1991), although their case took place over the sea.

The cyclone centre paths in the factor separation simulations are shown on Fig. 6. The cyclone centre path for the simulation with the total upper-level PV anomaly removed from the initial conditions is added to the picture. Considering the latter first, we can see that without the upper-level PV anomaly in the initial conditions the cyclone initiation point and movement were excessively changed. The shallow cyclone was indeed formed in the lee of the Ahaggar mountain (refer to Fig. 1), dominated by a weak advection of upperlevel PV from the boundary conditions over that area. Thus, the analysis suggests that a strong upper-level PV advection is crucial for the cyclogenesis in the lee of the Atlas to occur. The influence of orography on the cyclone paths was clearly resolved - the four closest cyclone paths to the Atlas range corresponded to the four simulations with orography included. Therefore, in the first place orography tended to move the location of the cyclone initiation to the favourable lee area where orographically induced low-level PV and thermal anomalies were the strongest. In contrast, inclusion of the upper-level PV perturbation moved the position of the cyclone formation away from the mountain. It seems that the stability of the lower atmosphere on the windward side of the Atlas played an important role in localising the formation place. Namely, in simulations with the upper-level PV perturbation included, the lower atmosphere was less stable underneath. A closer look reveals that in those simulations cold air parcels on the windward side were able to cross the mountain more efficiently moving the thermal anomaly more to the south-east.

There were significant differences noted in the times the cyclone reached the Mediterranean Sea. The two slowest cyclones were attached to orographically, while the two fastest ones to upper-level potential vorticity dominated simulations. Sensible heat flux did not have a significant impact on the cyclone track variability. The aforementioned strong dependency indicates that the orographic influence was to keep the cyclone in the mountain lee, while the upper-level PV anomaly tended to induce a faster advection of the lowlevel pressure system to the Mediterranean Sea.

5 Conclusions and final remarks

The numerical sensitivity study investigated the initial phase of a deep Mediterranean cyclone that took place in the lee of the Atlas Mountains in November 2004, and caused a range of severe weather events throughout the Mediterranean region.

Orography proved responsible for the first phase of the lee cyclogenesis, where a shallow cyclone formed over the barotropic area in the lee of the High Atlas, due to frontal retardation and creation of the associated thermal anomaly. The second phase of the deepening was characterised by the cyclogenetic influence of the upper-level potential vorticity perturbation (a part of the upper-level PV anomaly). With the total upper-level PV anomaly removed from the initial conditions, the cyclone did not form in the lee of the Atlas, what proves that upper-level dynamical factors were necessary ingredients of the Atlas lee cyclogenesis. It seems that the most pronounced feature of the surface sensible heat flux contribution was an afternoon cyclolysis. Namely, SSHF was accompanied with an increased vertical mixing in the afternoon ABL and an associated weakening of the baroclinic zone, inducing less intensive cyclone deepening.

The spread of the cyclone centres in the model simulations was shown to be a powerful tool in understanding the effect of different factors on the cyclone evolution. For instance, orography moved the cyclone initiation closer to the mountain and the favourable lee area where the thermal anomaly was the strongest and tended to keep the cyclone more stationary. On the other hand, the upper-level potential vorticity moved the cyclone formation location away from the mountain and was responsible for the faster advection of the cyclone to the Mediterranean Sea. Acknowledgements. The work of K. Horvath and I. Stiperski has been supported by the Ministry of Science, Education and Sports of Republic of Croatia under project number 0004001 and Ministerio de Medio Ambiente of Spain (Instituto Nacional de Meteorologia) scholarship grant (K. Horvath). The work of L. Fita has been supported by MEDEXIB: REN 2002-03482 grant.

Edited by: V. Kotroni and K. Lagouvardos Reviewed by: anonymous referee

References

- Alpert, P., Tsidulko, M., Krichak, S., and Stein, U.: A multi-stage evolution of an ALPEX cyclone, Tellus, 48A, 209–220, 1996.
- Davis, C. A. and Emanuel, K.: Potential vorticity diagnostics of cyclogenesis, Mon. Wea. Rev., 119, 1929–1953, 1991.
- Dudhia, J.: A nonhydrostatic version of the Penn State/NCAR mesoscale model: Validation tests and simulation of an Atlantic cyclone and cold front, Mon. Wea. Rev., 121, 1493–1513, 1993.
- Grell, G. A., Dudhia, J., and Stauffer, D. R.: A description of the fifth-generation Penn State/NCAR mesoscale mode (MM5), NCAR Techincal Note, NCAR/TN-398+STR, 117 p., 1994.
- Kuo, Y.-H., Reed, R. J., and Low-Nam, S.: Effects of surface energy fluxes during the early development and rapid intensification stages of seven explosive cyclones in the Western Atlantic, Mon. Wea. Rev., 119, 457–475, 1991.
- Romero, R., Ramis, C., and Alonso, S.: Numerical simulation of an extreme rainfall event in Catalonia: Role of orography and evaporation from the sea, Q. J. R. Meteorol. Soc, 123, 537–559, 1997.
- Stein, U. and Alpert, P.: Factor separation in numerical simulations, J. Atmos. Sci., 50, 2107–2115, 1993.